# **PETROLEUM 101:**

### EXPLORATION, DEVELOPMENT AND PRODUCTION

Petroleum Resources Development Division Energy Resource Development Bureau Department of Energy



Department of Energy Empowering the Filipino

# OUTLINE

- **1. Contracting System**
- 2. Petroleum Exploration
- 3. Development Planning
- 4. Production System & Facilities



# **The Contracting System**

- **1. Geophysical Survey and Exploration Contract**
- 2. Service Contract

» Petroleum Energy Contracting Round

» Philippine Conventional Energy Contracting Program



- **1. Geological and Geochemical Studies** 
  - Field Sampling
  - Laboratory Analysis
- 2. Geophysical Studies
  - Seismic Survey (Onshore/Offshore)
- 3. Exploration Drilling
  - Wells, Types of Rigs
  - Data Gathering



### **Geological Field Survey (Field Sampling)**



- Source & Reservoir Rocks Sampling
- Oil Sampling

Gas Sampling



#### **Laboratory Analysis**





Department of Energy Empowering the Filipino

### **Geophysical Studies**

#### **Seismic Survey**

- **Onshore Seismic Survey** \*\*
- **Offshore Seismic Survey (2D, 3D & 4D)** •
  - Acquisition  $\triangleright$
  - Processing
  - Interpretation  $\triangleright$

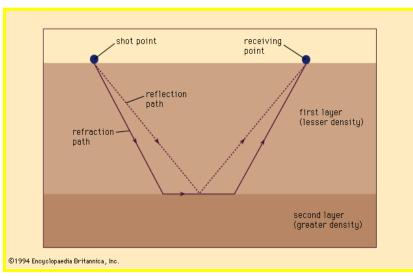




### **Onshore Seismic Survey**

- Shot holes are drilled to penetrate the ground's weathered zone.
- An explosive charge, usually dynamite, is loaded into the shot holes and detonated, sending sound waves into the sub-strata which are variably reflected back to the surface.







### **Onshore Seismic Survey**







Sound waves reflected from the sub-surface are picked up by an array of geophones (receivers) which are laid out on the ground along a seismic line and connected to recording instruments through a seismic cable.



### **Offshore Seismic Survey**




Department of Energy Empowering the Filipino

### **Offshore Seismic Survey**

An energy pulse (from an air explosion or an electrical discharge) is sent to the subsurface layers and reflected waves are picked up by hydrophones (receivers) contained in a streamer (cable) being towed by the survey vessel.







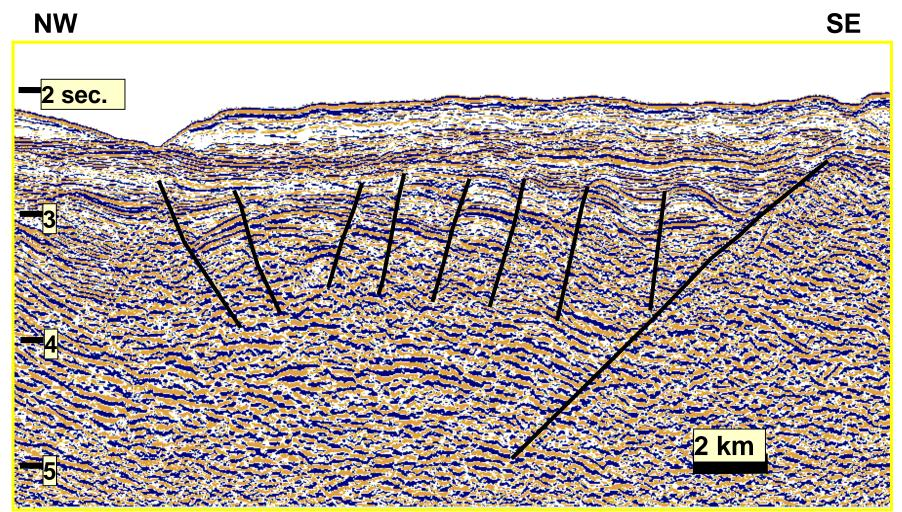
### **Seismic Data Processing**



The processing outputs are used by geophysicists or explorationists in their interpretation work; paper plots for manual interpretation or digital data for workstation interpretation.

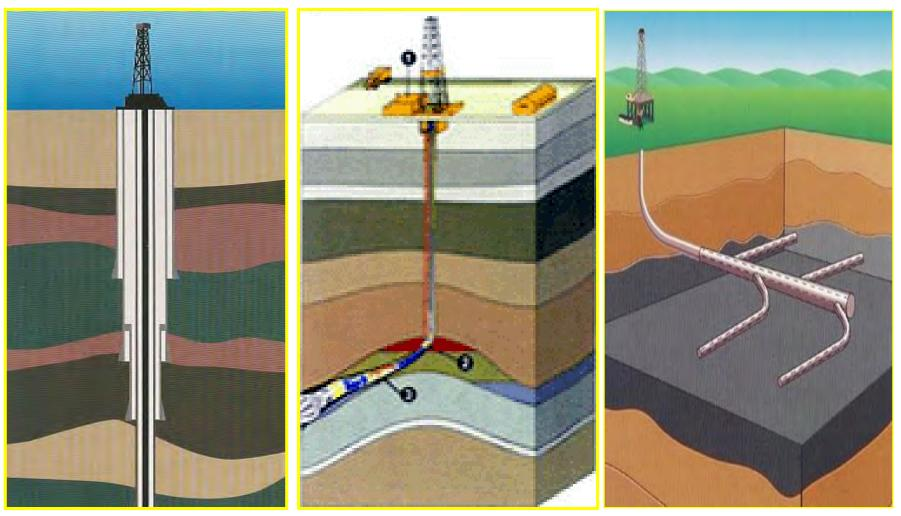


### **Interpreted Seismic Section**





### **Exploration Drilling**





### **Drilling Rig (Onshore)**







### **Drilling Rigs (Offshore)**



♦ JACK-UP – water depth is < 350 ft.</p>

#### **\* SEMI-SUBMERSIBLE**

for water depth of about 6,000 ft.

#### **A DRILLSHIP** - for water depth of 13,000 ft.



### **\* PROCESS AND FIELD FACILITIES**

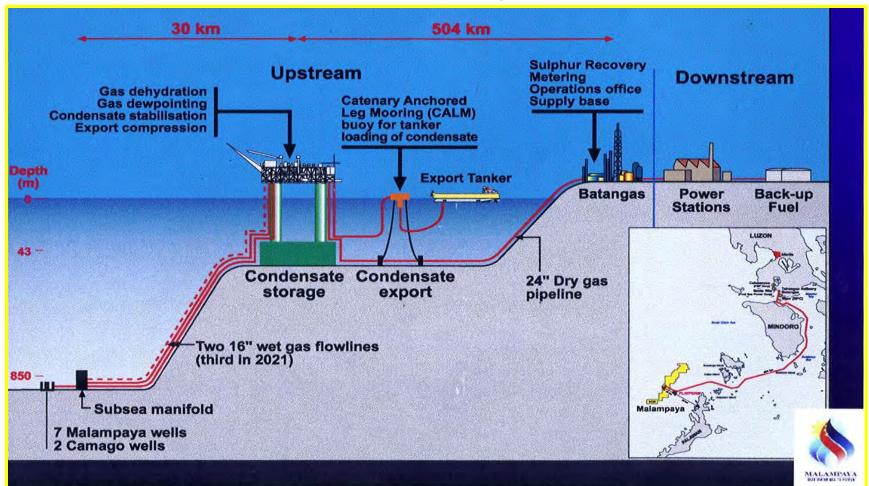
- Deepwater Development Systems (FPSO, FPS, SPAR)
- Field Facilities (CGS, FPSO, WHP, FSU, OGP)
- Pipelines (Routing, Landfall Sites)

### **\* DEVELOPMENT OPTIONS**

- Deepwater Oil and/or Gas Discovery
- Shallower Oil and Gas Discovery

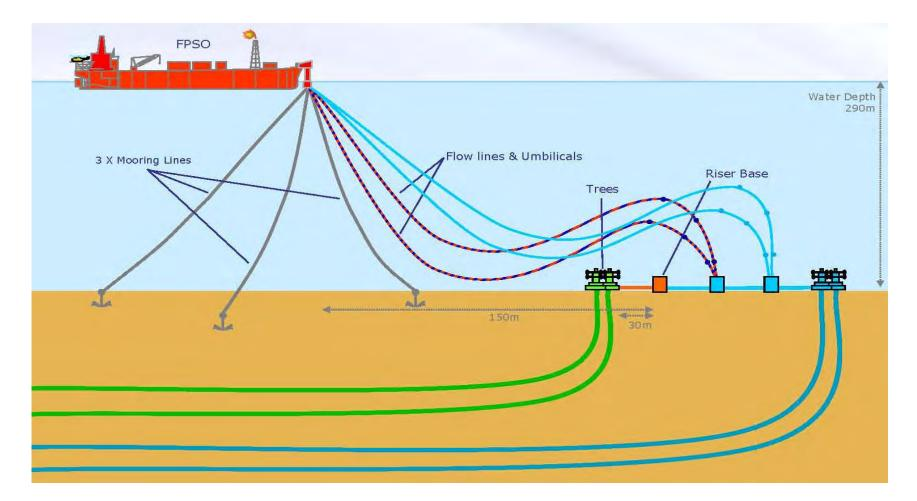


#### Development Concept of Malampaya Gas-to-Power Project






### **Galoc Field Development Concept**





### **Development Drilling**

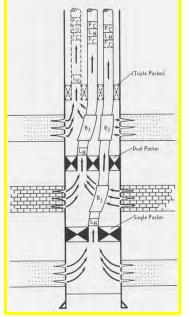


#### Development Wells

- Producer
- Injector

#### **\* Well Completion**







### **Production System & Facilities**

#### **\* Onshore Wellhead**







### **Production System & Facilities**





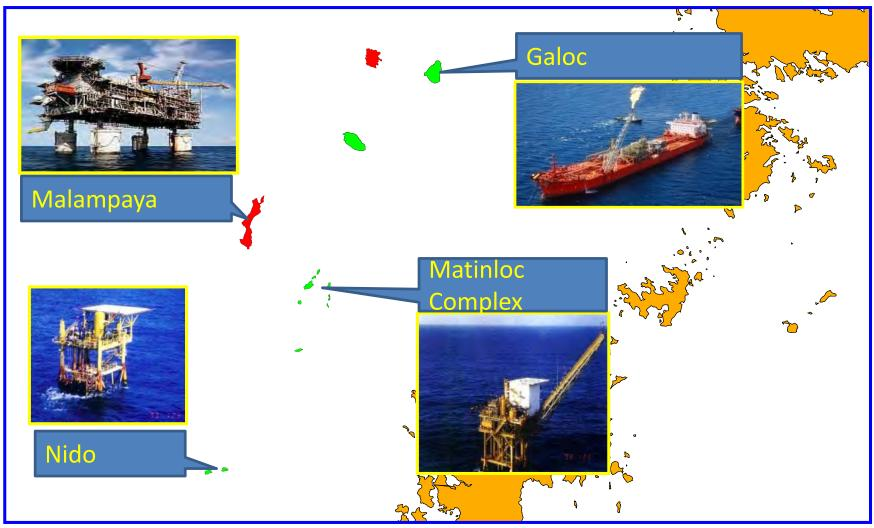






## **Production System & Facilities**

#### **Current Offshore Producing Fields**





# **Thank You!**

